## **European Maritime Day**

# Digital transformations supporting coast guard functions – workshop

### **EMSA**

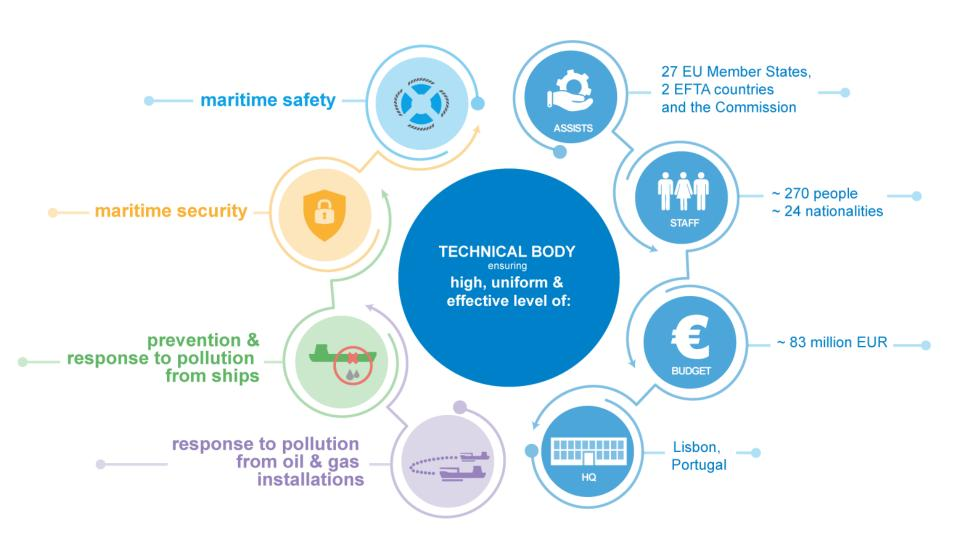
Leendert Bal
Head of Department
Safety, Security and Surveillance

Ravenna / 19 May 2022



### **EMSA** in a nutshell





## EMSA's strategic framework





service provider

reliable partner

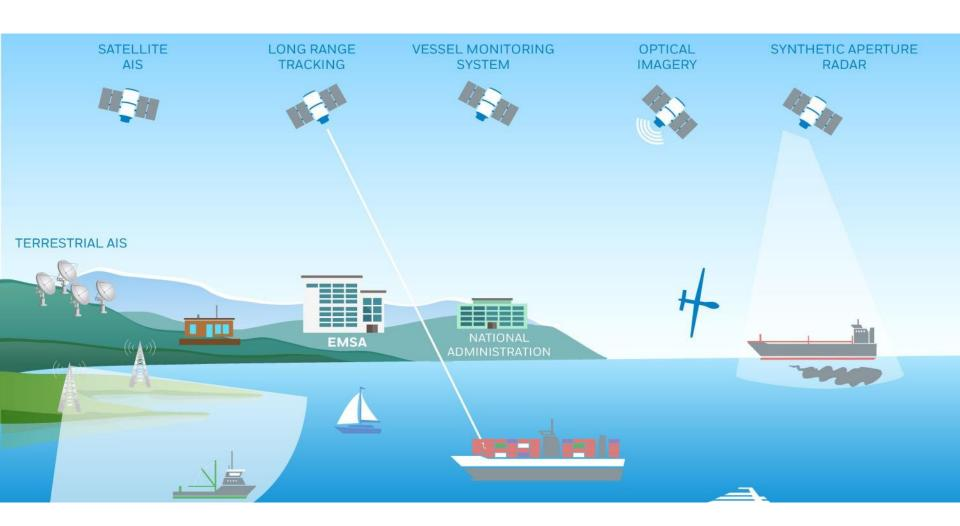
- international reference
- knowledge hub

Modern organisational management efficient, stakeholder oriented, smart, transparent and gender balanced

as

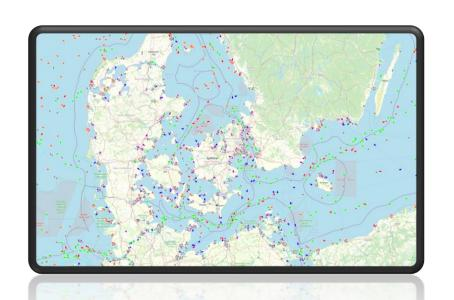
## **Maritime Data Sources**





## **Integrated Maritime Services (IMS)**





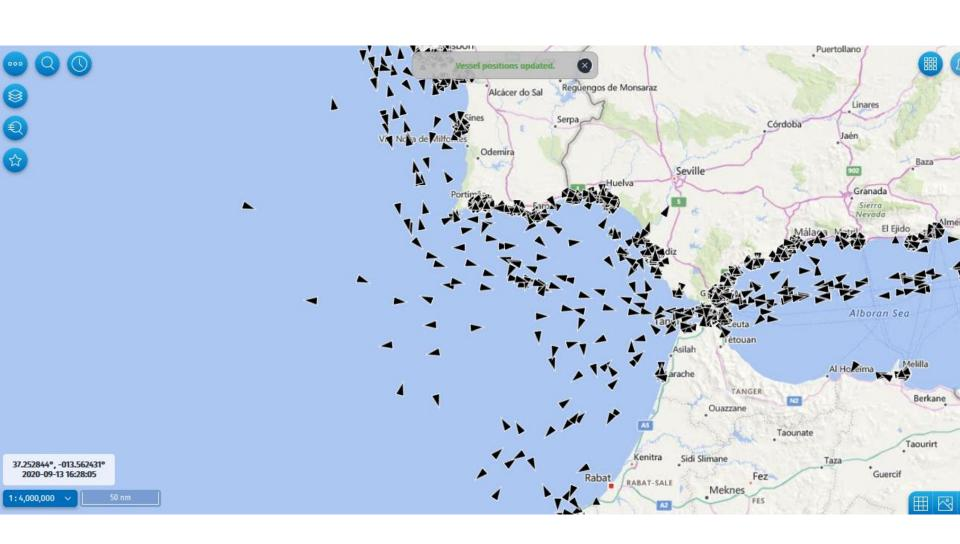
# What can I get from the IMS?

Maritime Picture

Graphical interface(s) – web browser and Mobile
Webservices for specific data and functionalities
Automatic detection and alerting
'Operation specific' information/ data

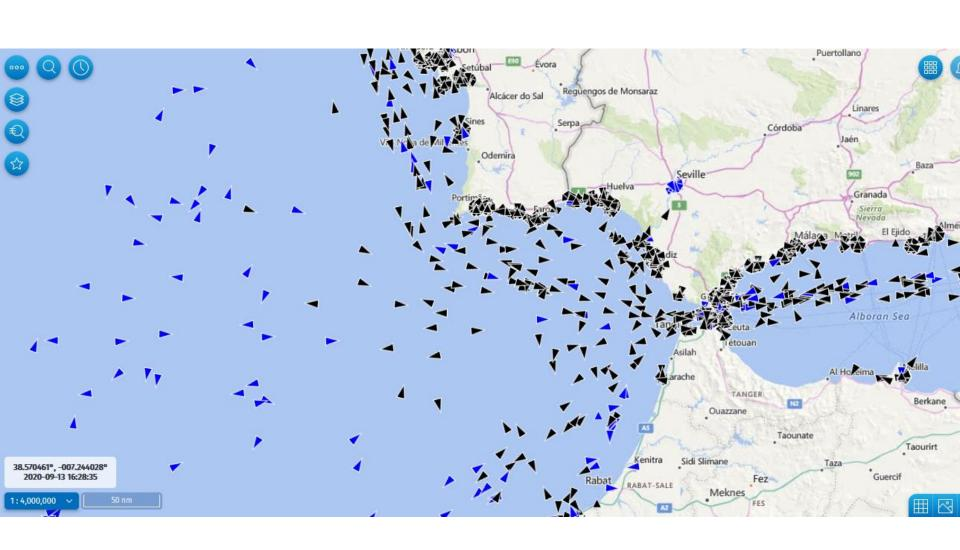
## **IMS** with T-AIS only





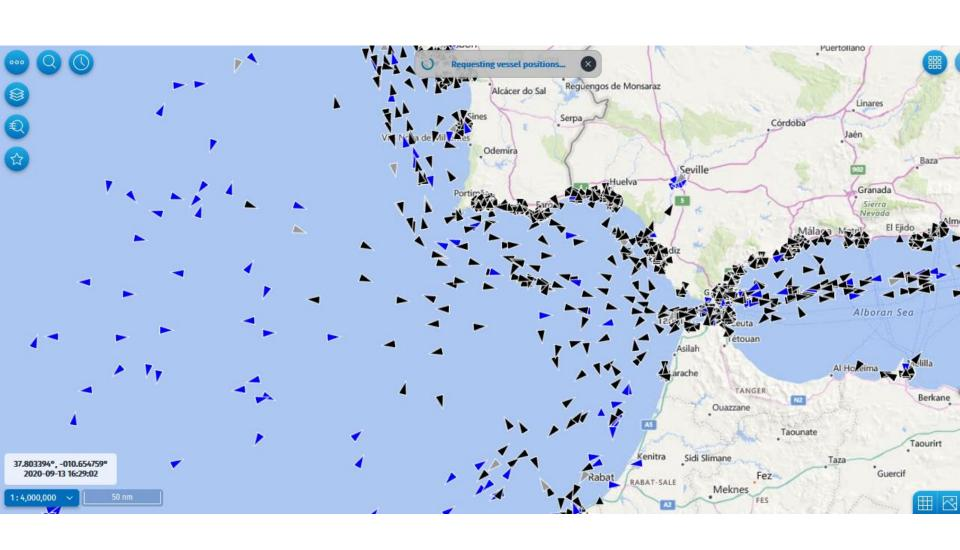
## **IMS** with T-AIS and S-AIS





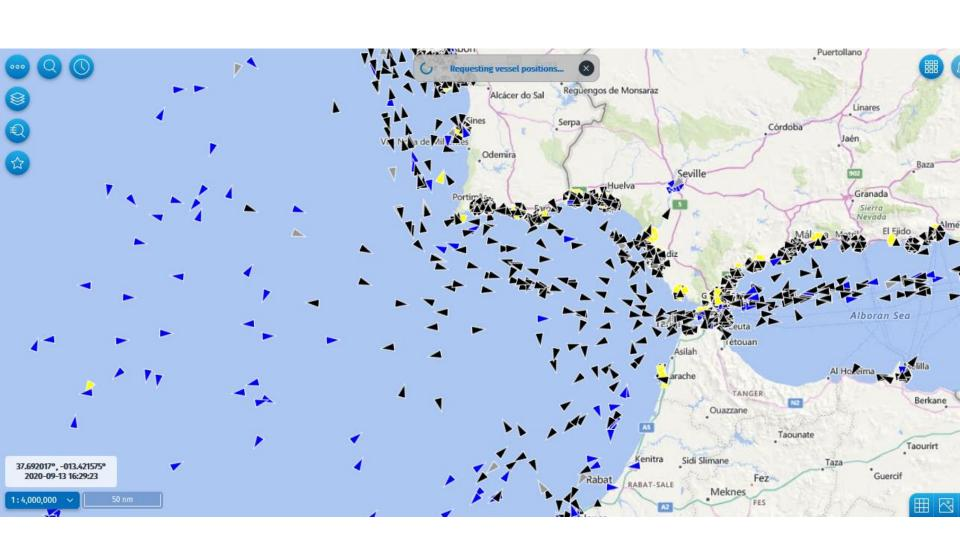
## IMS with T-AIS, S-AIS and LRIT





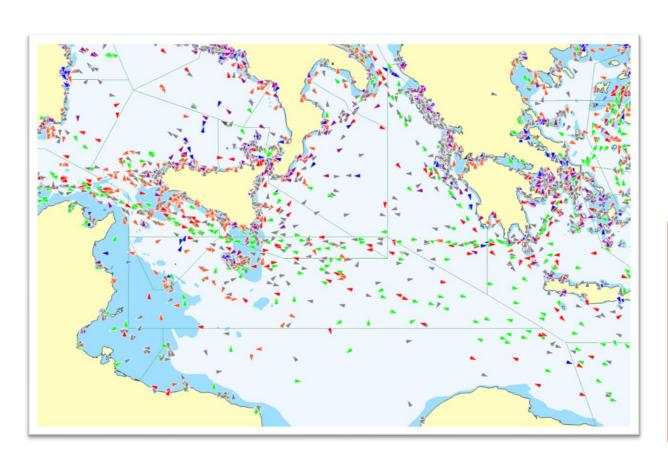
## IMS with T-AIS, S-AIS, LRIT and VMS






## **Integrated Maritime Services (IMS)**





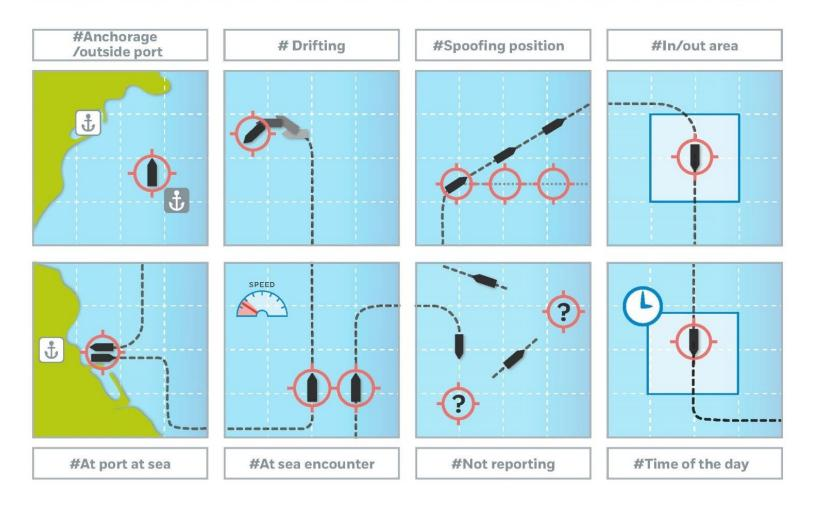




## **Automated Behaviour Monitoring**



#### **AUTOMATIC DETECTION AND ALERT TRIGGERING OF SHIP BEHAVIOUR**



## **Automated Behaviour Monitoring**

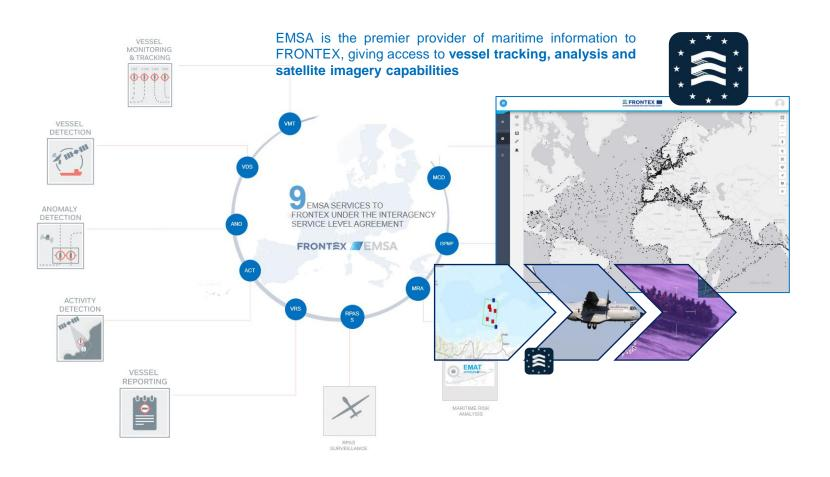




## Integrated Maritime Services (example)



#### **EMSA's support to Border Control**




## **Earth Observation Services Satellite imagery**



#### **SAR DATA**


QUASI REAL TIME\* DELIVERY (20') TO USERS



Barcelona, Spain -TSX ST @ DLR eV. 2019, Distribution Airbus Defence and Space GmbH

#### **OPTICAL DATA**

NEAR REAL TIME\* DELIVERY (30') TO USERS



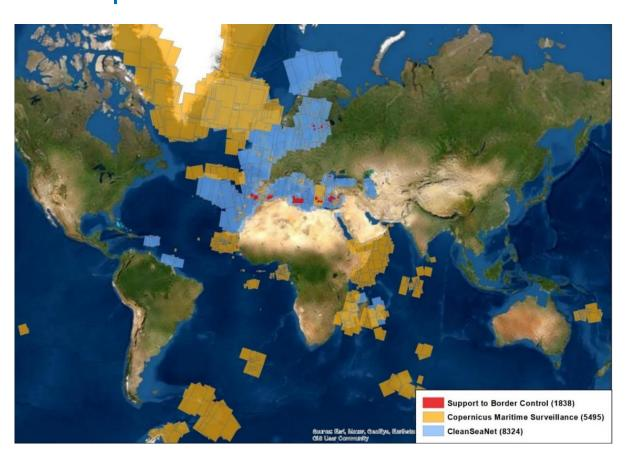
Ponta Delgada - Azores, Portugal - WV2 © 2018 European Space Imaging/DigitalGlobe, a MAXAR company

<sup>(\*)</sup> Depending on acquisition size and value added products

## **Earth Observation Services Coverage (2020)**



**15,657** EMSA EO services (2020)



8324 CleanSeaNet
5495 Copernicus Maritime Surveillance Service
1831 Support to Border Control

## **RPAS** portfolio



#### **Pollution monitoring**



> 4h EO/IR, sniffer



>35min EO/IR



>50min EO/IR, sniffer

#### **Multipurpose Maritime Surveillance**



> 10h, 500 km EO/IR, Mar. radar, radar detector, phone detector, rescue boat for 8 people



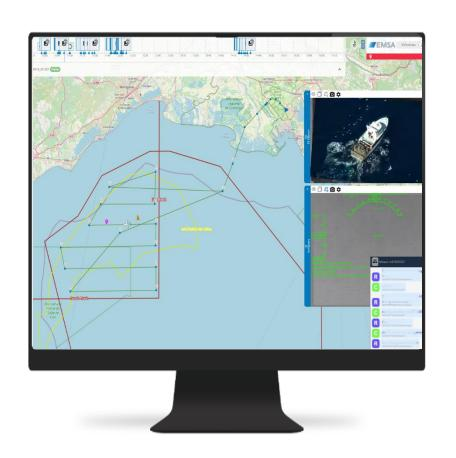
>6h, 200km EO/IR, opt. scanner VIS



9-15h (depending on payload) up to 400km autonomy EO/IR, Radar

## **RPAS** operations – Data sharing





#### **EMSA RPAS Data Centre**

- Plan
- Follow
- Communicate
- Detect
- Analyse
- Collect



- twitter.com/emsa\_lisbon
- facebook.com/emsa.lisbon

